

CADSWES

University of Colorado

Center for Advanced Decision Support for Water and Environmental Systems

New RiverWare GUI and I/O Features

RiverWare User Group Meeting February 10-11th, 2010

Phil Weinstein and Patrick Lynn

GUI and I/O – Outline

- Overview: New GUI features in RiverWare 5.1
- Overview: GUI and I/O in RiverWare 5.2
 - Slot dialog enhancements: RPL Expression / List Slot
- Demos
 - Find Inputs dialog ... SCT
 - Notes on Series Slots (redesigned)
 - Plotting enhancements ... Tabular Series Slot Report
 - Background Images
- Upcoming: Geo-referencing Simulation Objects ... GIS Integration Features

Overview: New GUI in RiverWare 5.1

- May 2009 Release of RiverWare:
 - New Qt4 Simulation Workspace:
 - ... Hand Drag ... Locator Modes
 - ... Support for a Background Image
 - ... Close All Dialogs function
 - New Dialog: Find Series Slots with Inputs
 - Plot Page Selection List, other plotting enhancements
 - SCT Run Status Panel
 - Open Series Slots: Optionally shows Rule Priorities
 - Improved Model Run Analysis Dialog

Overview: GUI and I/O in RiverWare 5.2

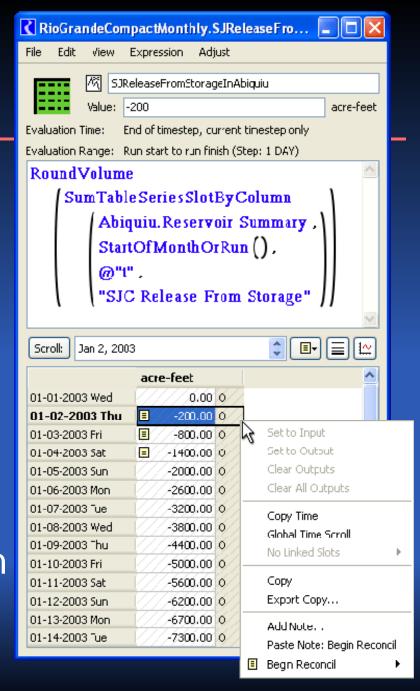
- Redesign of Notes on Series Slots
- SCT Enhancements, various
- Slot Dialog Enhancements
 - Expression Slot Dialog reimplementation
 - Periodic Slot: Row (time) Headers for Regular Intervals
 - List Slot Dialog
- New Output Device: Tabular Series Slot Report
- User Settable Font (for all of RiverWare)
 - ... experimental / not persistent.

Expression Slot Dialogs

Reimplementation using standard Slot dialog classes.

Supports:

- Copy Functions
- Series Annotations
- Time Navigation
- Series Display Compression

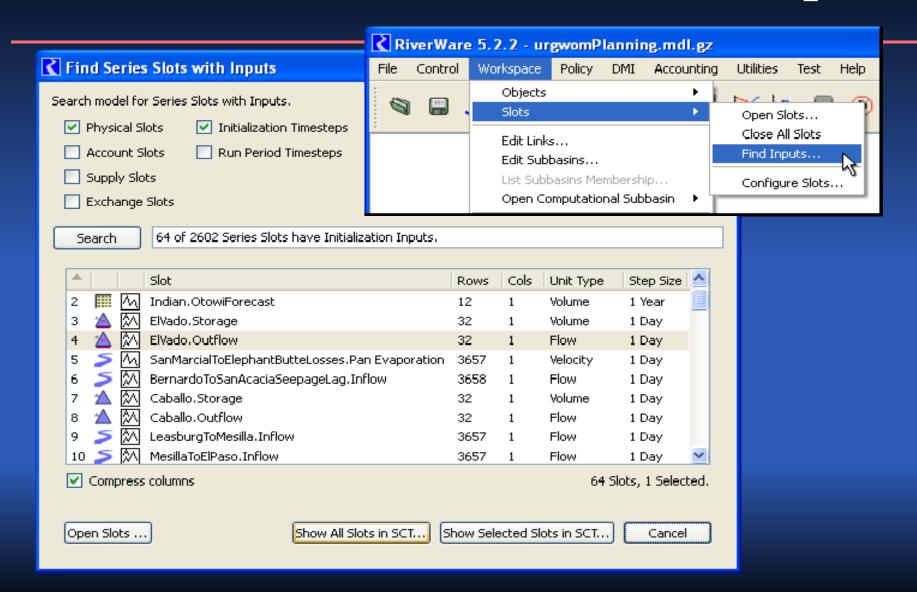


List Slot Dialog (RiverWare 5.2.1)

- Added type icons for the overall Slot and for Slot Items.
- ➤ Double clicking Slot Item opens that Item's dialog.
- Removal of Apply / Cancel paradigm (from Scalar Slot dialog too).



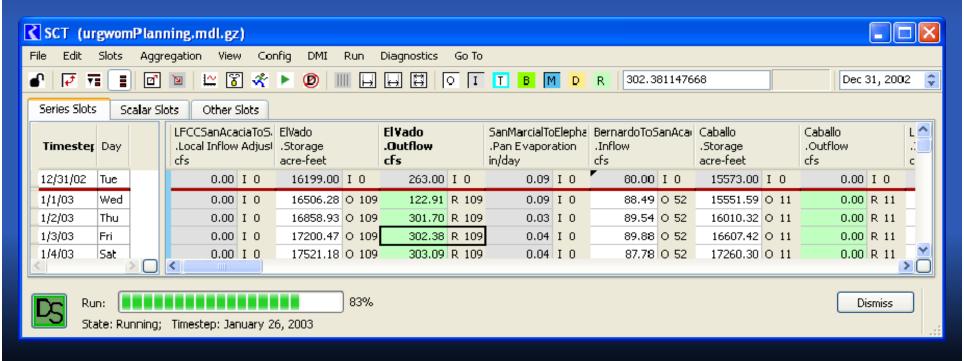
Demo: Find Series Slots with Inputs



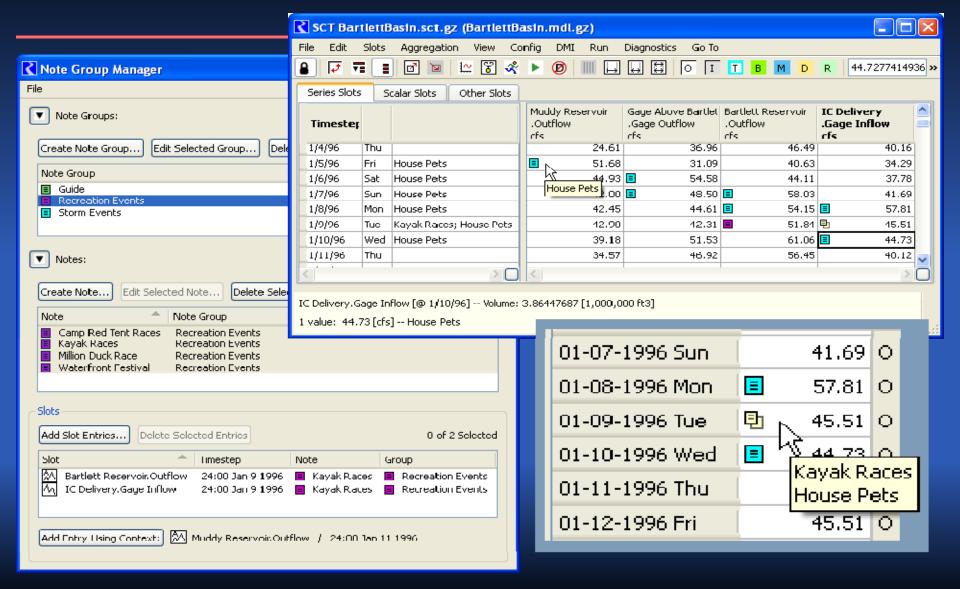
Demo: SCT Enhancements

- Flag Letters and Rule Priorities
- Table Slots tab shows Slot Column Labels
- Copy Slots (e.g. to Output Device)

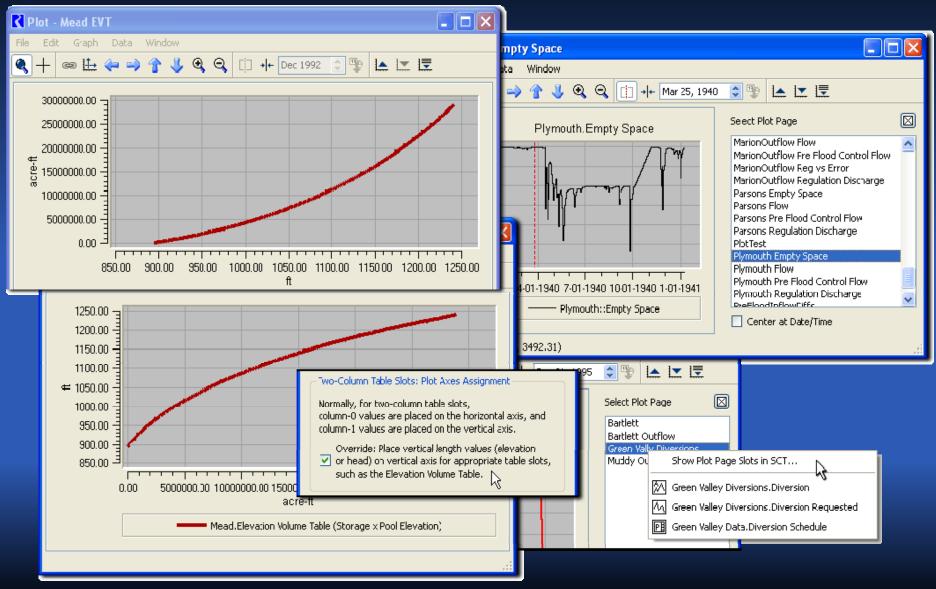
- Copy / Paste Notes
- Import Paste
- Export Copy
 enhancement



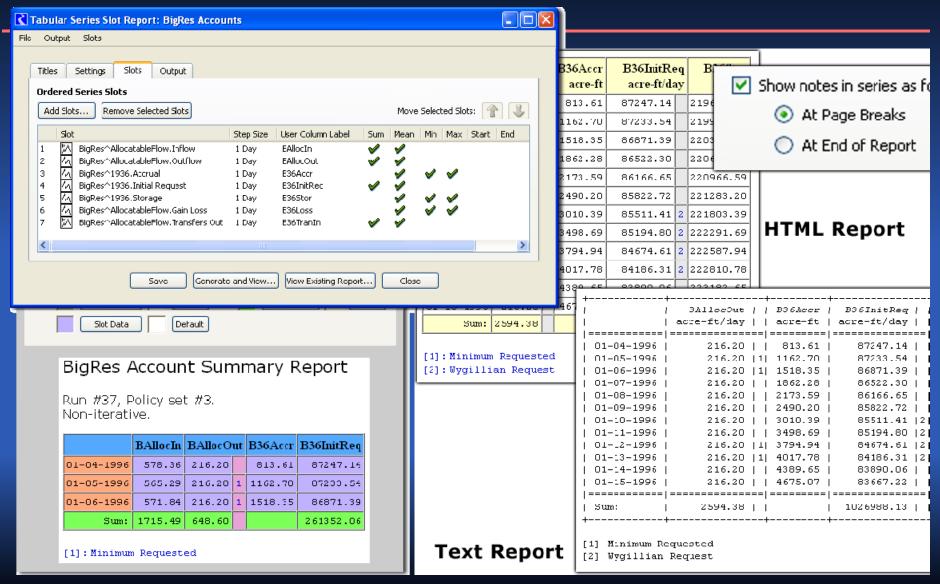
Demo: Series Notes Redesign



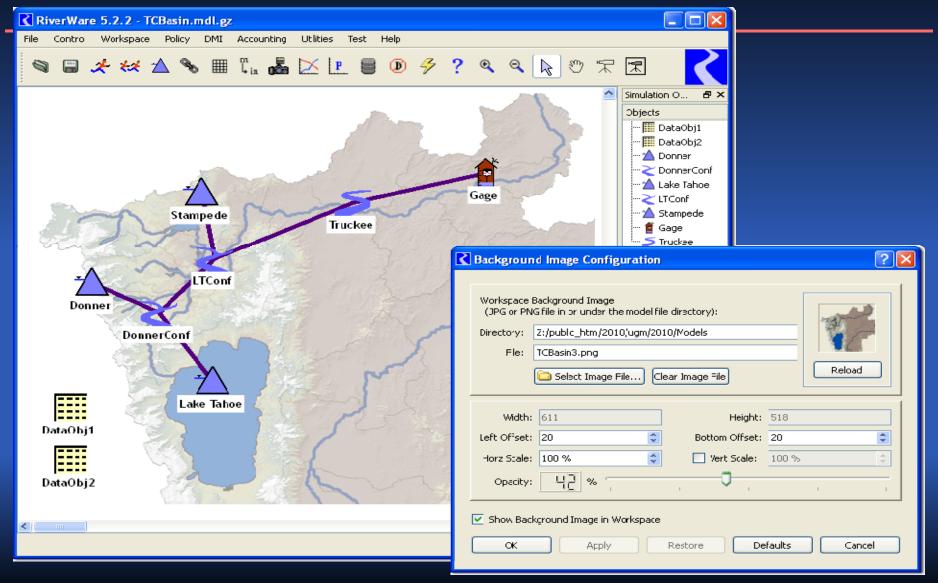
Demo: New Plotting Features



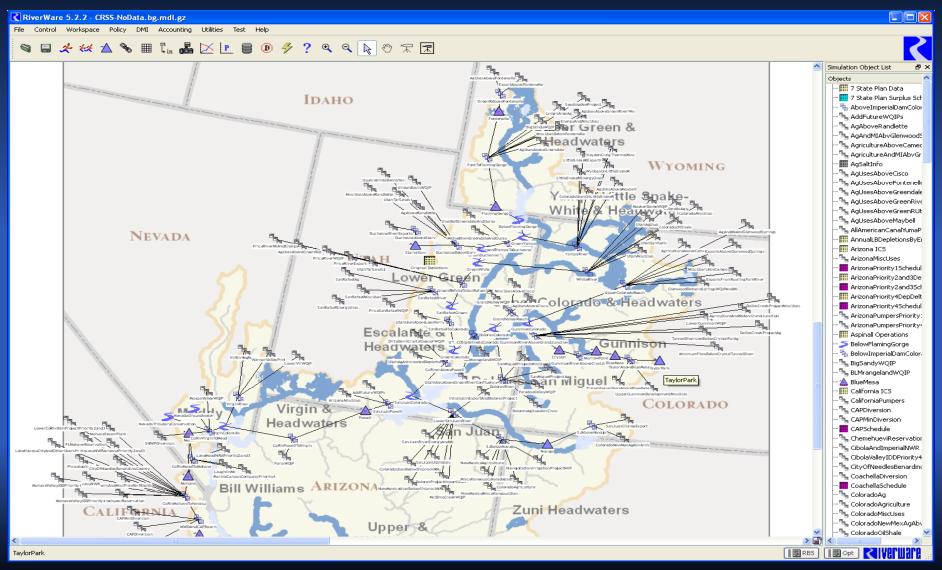
Demo: Tabular Series Slot Report



Demo: Background Image



Background Image: Actual Use Courtesy of USBR / CADSWES office



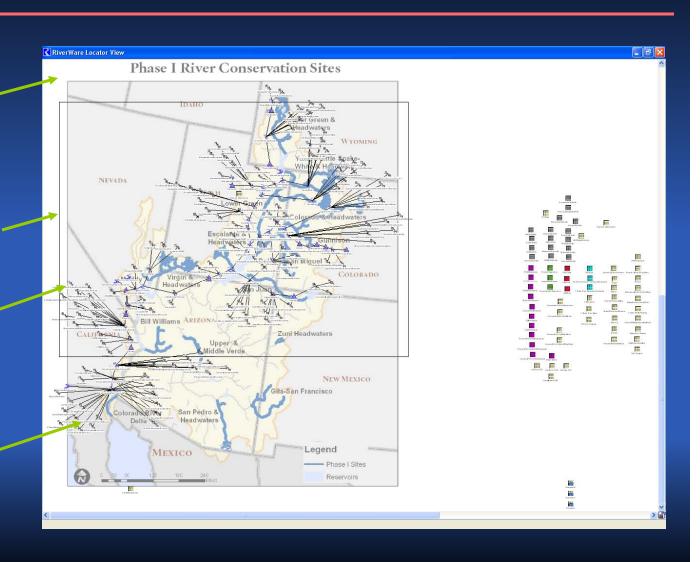
Components of a Workspace View

Canvas


Display Area

Image

Objects



Limitations of the Simulation View



Upcoming: New Geospatial View

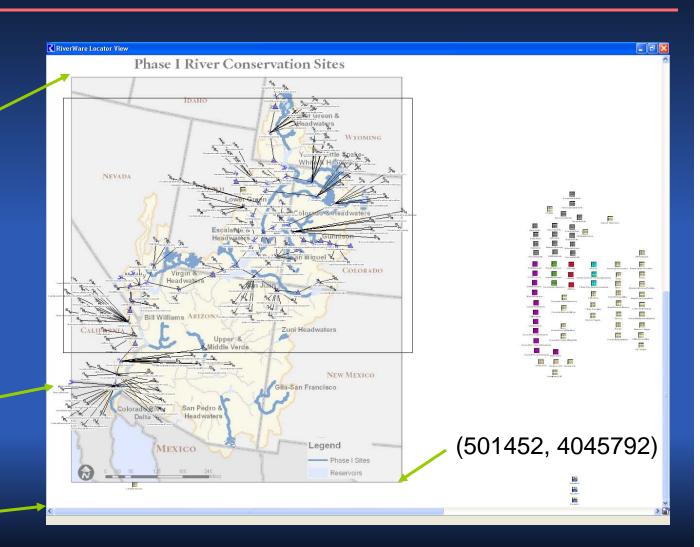
- Coordinate system defined by projection
- Projection locations known for:
 - Canvas
 - Map
 - Objects
- Import/Export of object spatial coordinates

Adding Spatial Information to the Geospatial View

(375223, 4289922)

(374501, 4108823)

(373452, 4045792)



Additional Possibilities for GIS Integration

- Geospatial View Enhancements
 - Layers
 - Visualization of spatial data
 - Custom legend
- Spatial Analysis
 - Catchment delineation
- Additional GIS database support
 - Name mapping
 - Tabular view of data
 - Direct connection